

Program Highlight Complete Streets



Community Challenge: Chronic Diseases

Status:

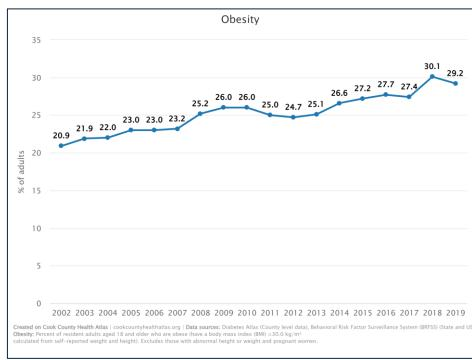


26.9% obese (2010)

30.1% obese (2015 – 2019)

68.1% overweight or obese (2015 -2019)

- Leading cause of death and disability, and major driver of high healthcare costs
- Contributing to this burden is the prevalence of overweight/obesity, poor nutrition and physical inactivity
- Higher obesity and low physical activity prevalence are concentrated in the West and South suburban regions
- Obesity contributes to chronic diseases (DM, heart disease)







Program Highlight: Complete Streets

Intervention Alignment Matrix

	CCDPH	ССН		Cook County
Strategic Priority/Pillar	WePLAN 2025	Strategic Plan 2023 – 2025	Change Institute	Policy Roadmap 2018
Primary Care & Behavioral Health	lacksquare			
Healthy Environments				
Education and Economic Opportunities				
Patient Safety				
Health Equity, Community Health		Ø		
Workforce				
Fiscal Resiliency				
Patient Experience				
Performance Improvement				
Innovation & Transformation				
Cancer				
Diabetes			Ø	
Heart Disease			Ø	
Neurologic Disease (e.g., stroke)				
Healthy Communities				Ø
Vital Communities				Ø
Safe/Thriving Communities				
Sustainable Communities				Ø
Smart Communities				Ø
Open Communities				





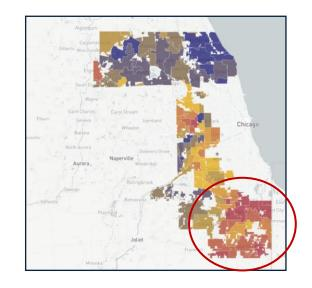
Complete Streets

"Streets for everyone"



- Designed for safe and convenient use, regardless of age or ability; promote walking, biking, access to public transit, and improvements to transportation infrastructure
- Benefits include increased physical activity and reduced risk of obesity and other health problems like heart disease and diabetes

- Supported 18 municipalities in the south suburbs based on community need, readiness, and political will
- Partnered with South Suburban Mayors and Managers Association (SSMMA) with funding from Illinois Public Health Institute as part of a 5-year CDC grant



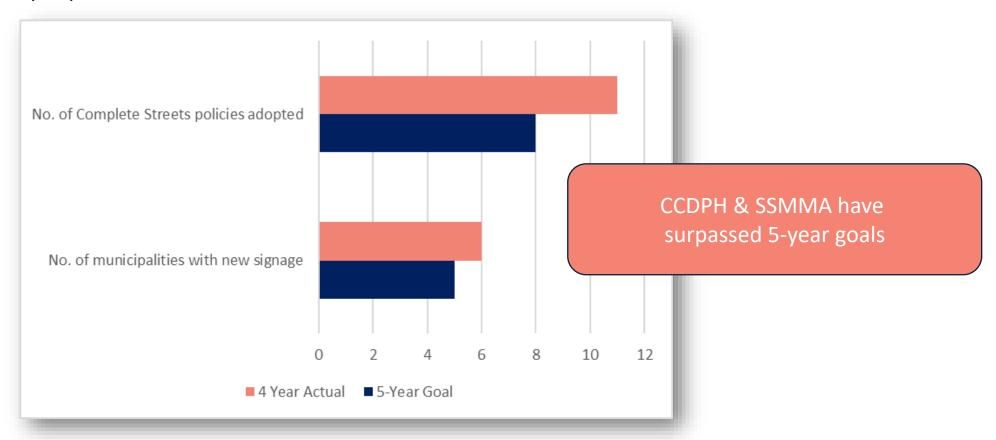




Complete Streets

Progress

5-Year Goal: Implement Complete Streets policies in 8 municipalities and distribute wayfinding signage to 5 municipalities by September 29, 2023.





Focal Communities

Municipality	New Complete Streets Policy	Wayfinding Signage to Everyday Destinations	2020 Surface Transportation Program Funded Project
Alsip	X		
Burnham	X	X	
Calumet City	Existing policy*	X	\$4,026,566
Calumet Park	Existing policy*		\$457,000
Country Club Hills	X		
Dolton		X	
East Hazel Crest	X		
Glenwood	X		
Harvey	Existing policy*		\$4,950,563
Hazel Crest	In development	X	
Lansing	X		
Matteson	X		
Posen	X		
Richton Park	Existing policy*		\$280,000
Riverdale	Existing policy*	X	
Robbins	X		
Sauk Village	X	X	
University Park	X		





^{*} Community passed a local complete street policy during previous CCDPH funded projects

Complete Streets

Impact

130,000 people est. to be reached

Nearly \$10 million in investments from 2020 STP funds

1,200 new wayfinding signage



Village of Burnham Mayor Holding Up the Village's New Wayfinding Signage





Program Highlight Lead Poisoning Prevention



Community Challenge: Lead Exposure

Pre-1978 housing can contain lead paint hazards

Status:

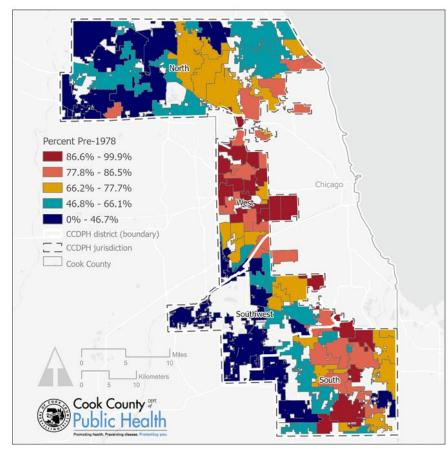


Number of new children identified with HIGH EBLLs declined



More children referred for services (action level EBL reduced)

- EBLLs cause damage to children (cognitive delays, health impairment, and behavioral challenges)
- 700,00 housing units in SCC were built before 1978; estimate 40-50% have hazards



Data source: Cook County Assessor Parcel Data (2021)





Program Highlight: Lead Poisoning Prevention

Intervention Alignment Matrix

	CCDPH	ССН		Cook County
Strategic Priority/Pillar	WePLAN 2025	Strategic Plan 2023 – 2025	Change Institute	Policy Roadmap 2018
Primary Care & Behavioral Health				
Healthy Environments	<u> </u>			
Education and Economic Opportunities				
Patient Safety				
Health Equity, Community Health		Ø		
Workforce				
Fiscal Resiliency				
Patient Experience				
Performance Improvement				
Innovation & Transformation				
Cancer				
Diabetes				
Heart Disease				
Neurologic Disease (e.g., stroke)			⊘	
Healthy Communities				Ø
Vital Communities				
Safe/Thriving Communities				
Sustainable Communities				
Smart Communities				
Open Communities				

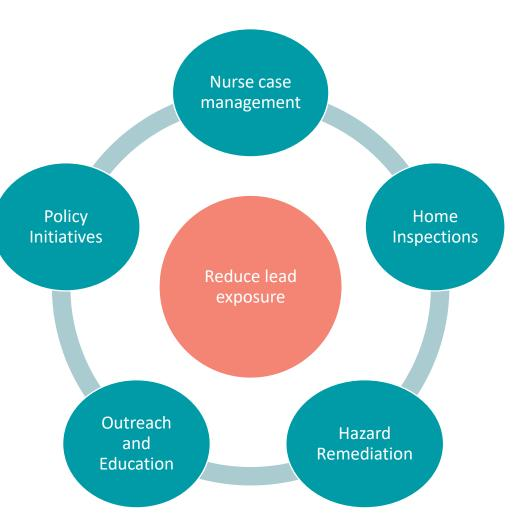




Lead Poisoning Prevention

Intervention

- Supports families through referral, education, and resources
- Provide outreach, education and engagement to increase awareness/change behavior
- Reduces lead hazards through grant-funded remediation
 - Average cost is \$11,000 per unit
 - Funds available: \$4M Fed, \$3M local fund
 - Current resources reduce lead hazards by 0.2 0.3%
- Policy development strengthens systems
 - Early Intervention automatic eligibility







Lead Poisoning Prevention

Progress and Impact

- CCDPH manages 200 new children with lead exposure annually
- 1,500 total units remediated since 2000
- Remediated 202 units since 2018 with increased investments
- 88% of all remediations occurred in the West and South

BREAKING NEWS

Cook, McHenry counties offer new program to remove lead paint hazards from homes

By Robert McCoppin Chicago Tribune Oct 21, 2021 at 5:22 pm







Lead Poisoning Prevention

Progress and Impact (cont'd)

Remediations by CCDPH District, 2018 - present		
	% of all	
CCDPH District	remediations	
West	50%	
South	33%	
Southwest	13%	
North	3%	



Top 5 Communities with Most Cases of EBLLs, 2018 - present

	%	%
Municipality	cases	remediations
1. Cicero	16%	24%
2. Berwyn	8%	12%
3. Maywood	4%	6%
4. Chicago Heights	4%	5%
5. Harvey	3%	2.5%



Thank you

